## **OPERATOR RESPONSIBILITIES**

Operating a motor vehicle on National Forest System roads, National Forest System trails, and in areas on National Forest System lands carries a greater responsibility than operating that vehicle in a city or other developed setting. Not only must you know and follow all applicable traffic laws, you need to show concern for the environment as well as other forest users. The misuse of motor vehicles can lead to the temporary or permanent closure of any designated road, trail, or area. As a motor vehicle operator, you are also subject to State traffic law, including State requirements for licensing, registration, and operation of the vehicle in question.

Motor vehicle use, especially off-highway vehicle use, involves inherent risks that may cause property damage, serious injury, and possibly death to participants. Drive cautiously and anticipate rough surfaces and features, such as snow, mud, vegetation, and water crossings common to remote driving conditions. By your participation, you voluntarily assume full responsibility for these damages, risks, and dangers. Take care at all times to protect yourself and those under your responsibility.

Much of the San Bernardino National Forest is remote Medical assistance may not be readily available. Cellular telephones do not work in many areas of the San Bernardino National Forest. Take adequate food, water, first-aid supplies, and other equipment appropriate for the conditions and expected weather.

ALWAYS REMEMBER TO RESPECT PRIVATE LAND! PROTECT YOUR PRIVILEGE. STAY ON DESIGNATED ROADS AND TRAILS AND IN DESIGNATED AREAS.

Read and understand this map in its entirety. If you have questions please contact the San Bernardino National Forest for clarification.

As a motor vehicle operator on a National Forest System road, trail, or area, you must comply with this map, as well as all Federal, State, and local laws and regulations. Compliance with these rules is your responsibility.

### PROHIBITIONS

It is prohibited to possess or operate a motor vehicle on National Forest System lands on the San Bernardino National Forest other than in accordance with these designations (36 CFR 261.13).

Violators of 36 CFR 261.13 are subject to a fine of up to \$5,000, imprisonment for up to 6 months, or both (18 U.S.C. 3571(e)). This prohibition applies regardless of the presence or absence of signs.

This map does not display nonmotorized uses, oversnow vehicle uses, or other facilities and attractions on the San Bernardino National Forest. Obtain forest visitor information from the local national forest office.

Designated roads, trails, and areas may also be subject to temporary, emergency closures. As a visitor, you must comply with signs notifying you of such restrictions. A national forest may issue an order to close a road, trail, or area on a temporary basis to protect the life, health or safety of forest visitors or the natural or cultural resources in these areas. Such a temporary and/or emergency closures are consistent with the Travel Management Rule (36 CFR 212.52 (b), 36 CFR 261 subpart B).

The designation "road or trail open to all motor vehicles" does not supersede State traffic law.

# Motor Vehicle Use Map San Bernardino **National Forest**


California

2018 Forest

United States Department of Agriculture

# **PURPOSE AND CONTENTS** OF THIS MAP

The designations shown on this motor vehicle use map (MVUM) were made by the responsible official pursuant to 36 CFR 212.51; are effective as of the date on the front cover of this MVUM; and will remain in effect until superseded by next year's MVUM.



It is the responsibility of the user to acquire the current MVUM. This map shows the National Forest System roads, National Forest System trails, and the areas on National Forest System lands in the San Bernardino National Forest that are designated for motor vehicle use pursuant to 36 Code of Federal Regulations (CFR) 212.51. This MVUM also identifies the vehicle classes allowed on each route and in each area; and any seasonal restrictions that apply on those routes and in those areas.


Designation of a road, trail, or area for motor vehicle use by a particular class of vehicle under 36 CFR 212.51 should not be interpreted as encouraging or inviting use or implying that the road, trail, or area is passable, actively maintained, or safe for travel. Motor vehicle designations include parking along designated routes and at facilities associated with designated routes when it is safe to do so and when not causing damage to National Forest System resources. Seasonal weather conditions and natural events may render designated roads and trails impassable for extended periods. Designated areas may contain dangerous or impassable terrain. Many designated roads and trails may be passable only by high-clearance vehicles or four-wheeldrive vehicles. Maintenance of designated roads and trails will depend on available resources, and many may receive little maintenance.

# Legend

- △ Mountain Peak
- Forest Service Campground
- Forest Service Picnic
- Forest Service Motorized Trailhead
- **?** Forest Service Information Site
- Trails Open to Motorcycles Only, Yearlong
- Trails Open to Wheeled Vehicles Only < 50" in Width, Yearlong
- Trails Special Designation, Yearlong
- ---- Roads Open to All
- Roads Open to Highway Legal Vehicles Only, Yearlong
- Roads Open to Highway Legal Vehicles Only, Seasonal
- Roads Special Designation, Yearlong
- Interstate
- Local Road

Highway: US, State, County

- ////// National Monument Boundary
- Forest Boundary
- National Forest System Lands
- Non-National Forest System Land within the National Forest
- Wilderness





This motor vehicle use map identifies those roads, trails, and areas designated for the motor vehicle use under 36 CFR 212.51 for the purpose of enforcing the prohibition at 36 CFR 261.13. This is a limited purpose. The other public roads are shown for information and navigation purposes only and are not subject to designation under the Forest Service travel management regulation.

These designations apply only to National Forest System roads, National Forest System trails, and areas on National Forest System lands.

**INFORMATION SOURCES** 

Big Bear Discovery Center (909) 382-2790

Children's Forest Visitor Center (909) 867-5996

Front Country Ranger Station (909) 382-2850 Mill Creek Vistor Center (909) 382-2881 Barton Flats Visitor Center (909) 794-4861

San Jacinto Ranger Station (909) 382-2921 Santa Rosa and San Jacinto Mountains National Monument Visitors Center (760) 862-9984

> San Bernardino National Forest Supervisor's Office (909) 382-2600

For Emergercies Please Dial 911

San Bernardino National Forest Web Page https://www.fs.usda.gov/sbnf/

www.treadlightly.org

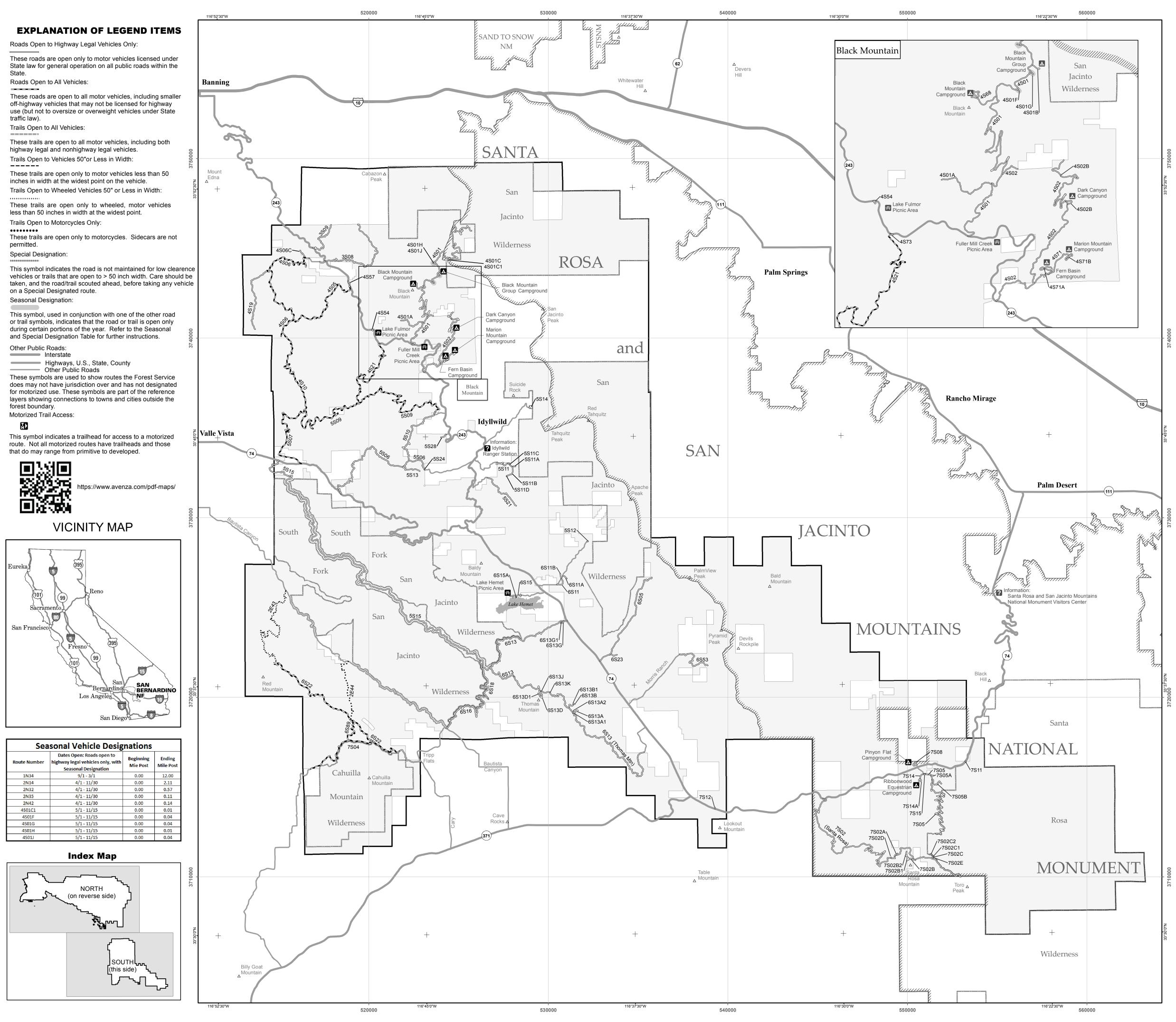
### **PARKING STATEMENT**

Motor vehicles may be parked within one vehicle length from the edge of the road surface when it is safe to do so without causing damage to NFS resources or facilities, unless prohibited by state law, a traffic sign, or an order (36 CFR261.54).

The U.S. Department of Agriculture (USDA) prohibits discrimination in all its programs and activities on the basis of race, color, national origin, age, disability, and here applicable, sex, marital status, familial status, parental status, religion, sexua prientation, genetic information, political beliefs, reprisal, or because all or part of an dividual's income is derived from any public assistance program. (Not all prohibite bases apply to all programs.) Persons with disabilities who require alternative means communication of program information (Braille, large print, audiotape, etc.) should ontact USDA's TARGET Center at (202) 720-2600 (voice and TDD). To file a omplaint of discrimination, write to USDA, Director, Office of Civil Rights, 1400 ndependence Avenue, S.W., Washington, D.C. 20250-9410, or call (800) 795-3272 voice) or (202) 720-6382 (TDD). USDA is an equal opportunity provider and

N





Seasonal Vehicle Designations			
Route Number	Dates Open: Roads open to highway legal vehicles only, with Seasonal Designation	Beginning Mie Post	Endir Mile P
1N34	9/1 - 3/1	0.00	12.0
2N14	4/1 - 11/30	0.00	2.1
2N32	4/1 - 11/30	0.00	0.53
2N35	4/1 - 11/30	0.00	0.11
2N42	4/1 - 11/30	0.00	0.14
4S01C1	5/1 - 11/15	0.00	0.0
4S01F	5/1 - 11/15	0.00	0.04
4S01G	5/1 - 11/15	0.00	0.04
4S01H	5/1 - 11/15	0.00	0.0
4S01J	5/1 - 11/15	0.00	0.04

