#### **OPERATOR RESPONSIBILITIES**

Operating a motor vehicle on National Forest System roads, National Forest System trails, and in areas on National Forest System lands carries a greater responsibility than operating that vehicle in a city or other developed setting. Not only must you know and follow all applicable traffic laws, you need to show concern for the environment as well as other forest users. The misuse of motor vehicles can lead to the temporary or permanent closure of any designated road, trail, or area. As a motor vehicle operator, you are also subject to State traffic law, including State requirements for licensing, registration, and operation of the vehicle in question

Motor vehicle use, especially off-highway vehicle use, involves inherent risks that may cause property damage, serious injury, and possibly death to participants. Drive cautiously and anticipate rough surfaces and features, such as snow, mud, vegetation, and water crossings common to remote driving conditions. By your participation, you voluntarily assume full responsibility for these damages, risks, and dangers. Take care at all times to protect yourself and those under your responsibility.

Much of the Inyo National Forest is remote. Medical assistance may not be readily available. Cellular telephones do not work in many areas of the Inyo National Forest. Take adequate food, water, first-aid supplies, and other equipment appropriate for the conditions and

ALWAYS REMEMBER TO RESPECT PRIVATE LAND! PROTECT YOUR PRIVILEGE. STAY ON DESIGNATED ROADS AND TRAILS AND IN DESIGNATED AREAS.

Read and understand this map in its entirety. If you have questions please contact the Inyo National Forest for

As a motor vehicle operator on a National Forest System road, trail, or area, you must comply with this map, as well as all Federal, State, and local laws and regulations. Compliance with these rules is your responsibility.

#### **PROHIBITIONS**

It is prohibited to possess or operate a motor vehicle on National Forest System lands on the Inyo National Forest other than in accordance with these designations (36 CFR 261.13).

Violators of 36 CFR 261.13 are subject to a fine of up to \$5,000, imprisonment for up to 6 months, or both (18 U.S.C. 3571(e)). This prohibition applies regardless of the presence or absence of signs.

This map does not display nonmotorized uses, oversnow uses, or other facilities and attractions on the Inyo National Forest. Obtain forest visitor information from the local national forest office.

Designated roads, trails, and areas may also be subject to temporary, emergency closures. As a visitor, you must comply with signs notifying you of such restrictions. A national forest may issue an order to close a road, trail, or area on a temporary basis to protect the life, health or safety of forest visitors or the natural or cultural resources in these areas. Such a temporary and/or emergency closures are consistent with the Travel Management Rule (36 CFR 212.52 (b), 36 CFR 261 subpart be designation road or trail open to all motor vehicles" does not supersede State traffic law.

# Motor Vehicle Use Map Inyo National Forest

## **Bald Mountain & Little Antelope Valley**



United States Department of Agriculture

#### **INFORMATION SOURCES**

Inyo National Forest Website: www.fs.usda.gov/inyo Forest Supervisor's Office Inyo National Forest 351 Pacu Lane, Suite 200 Bishop, CA 93514 (760) 873-2400

InterAgency Visitor Center (Intersection of Hwy 395 and Hwy 136) Lone Pine, CA 93545 (760) 876-6222 (760) 873-2538 TDD (760) 876-6223 TDD

Mono Basin Scenic Area

P.O. Box 429

Lee Vining, CA 93541

(760) 873-2500

(760) 873-2501 TDD

**Mammoth Ranger Station** & Visitor Center P.O. Box 148 Mammoth Lakes, CA 93546 (760) 924-5500

(760) 873-2408 (760) 924-5531 TDD (760) 647-3045 TDD lount Whitney Ranger Station e Mountain Ranger Statior 798 North Main Street P.O. Box 8 Bishop, CA 93514

Lone Pine, CA 93545 (760) 876-6200 (760) 876-6201 TDD

> In Case of Emergency In case of medical or law enforcement emergencies, dial 911. Please be advised that many areas of the forest are not covered by regular cell phone service.



Get Forest Service maps on your phone using the map app! Scan the QR code and it will take you to pdf-maps.com where you can download the free map app for both IOS and Android.



#### **EXPLANATION OF LEGEND ITEMS**

Roads Open to Highway Legal Vehicles Only:

These roads are open only to motor vehicles licensed under State law for general operation on all public roads within the

Roads Open to All Vehicles:

These roads are open to all motor vehicles, including smaller off-highway vehicles that may not be licensed for highway use (but not to oversize or overweight vehicles under State traffic law).

Trails Open to All Vehicles:

These trails are open to all motor vehicles, including both highway legal and nonhighway legal vehicles.

Trails Open to Vehicles 50"or Less in Width:

These trails are open only to motor vehicles less than 50

inches in width at the widest point on the vehicle. Trails Open to Motorcycles Only:

••••• These trails are open only to motorcycles. Sidecars are not permitted.

Seasonal Designation:

This symbol, used in conjunction with one of the other road or trail symbols, indicates that the road or trail is open only during certain portions of the year. Refer to Seasonal and Special Designation Table for further instructions.

Other Public Roads and Trails: Highways, U.S., State Other Public Roads Other Public Trails

These symbols are used to show routes the Forest Service does not have jurisdiction over and has not designated for motorized use. These symbols are part of the reference layers showing connections to towns and cities outside the forest boundary.

Short Route Identifier:

designation information.

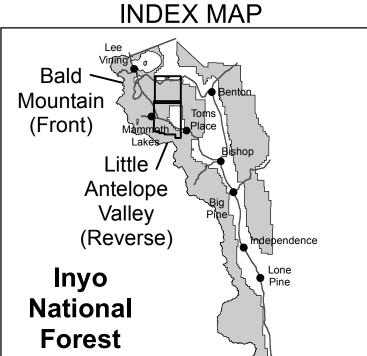
This symbol is used for routes that are too short to show an actual symbol type on the map. The symbol contains the number of the road or trail. Users should refer to the corresponding number in the Short Route Table for

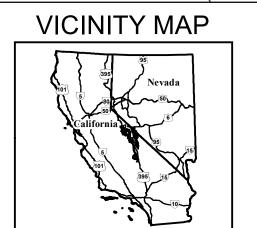
Areas Open to Cross Country Travel:

These are areas on National Forest System land that allow cross-country travel by motorized vehicles. Specific vehicle classes and seasonal designations may be indicated in the Seasonal and Special Designation Table.

#### Parking Notes

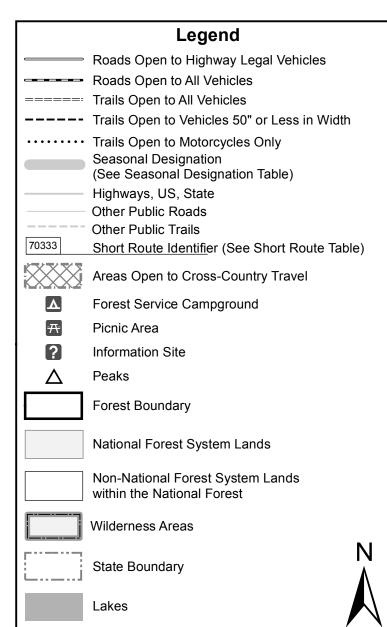
Motor vehicles may be parked within one vehicle length from the edge of the road suface when it is safe to do so without causing damage to NFS resources or facilities, unless prohibited by state law, a traffic sign, or an order (36 CFR261.54).





Short								
	<b>Routes Less</b>	٦	Րhan 500 Feet					
	Roads Open to All Vehicles, Yearlong							
Route Number	Length in Feet		Route Number	Length in Feet				
01N02D	268		01S04K	405				
01N02E	137		01S11B	372				
01N02G	350		01S17F	304				
01N02H	412		01S17N	314				
01N02J	216		01S17Q	369				
01N02K	469		01S19C	387				
01N02M	254		01S21H	229				
01N02N	87		01S27M	237				
01N02Q	180		01S27S	363				
01N02U	297		01S27V	228				
01S02C	320		01S51A	294				
01S04B	160		01S51B	267				
01S04C	106		01S56A	256				
01S04E	357		01S56D	242				
01S04F	77		01S56E	77				
01S04G	492		01S138D	207				

01S138E



Short Route Table - Bald Mountain Map Routes Less Than 500 Feet						
Roads Open to All Vehicles, Yearlong						
Route Number	Length in Feet		Route Number	Length in Feet		
01S144A	390		02S07E	92		
01S149B	314		02S07G	431		
01S155A	486		02S52A	205		
01S160B	422		02S52C	225		
01S161A	67		02S52D	179		
01S161B	140		02S162A	348		
02S04A-2	354		02S176B	170		
02S04C	106		03S47C	407		
02S06D	499					
====== Trails Open to All Vehicles, Yearlong						
Route Number	Length in Feet		Route Number	Length in Feet		
28E101	489					

### **PURPOSE AND CONTENTS** OF THIS MAP

The designations shown on this motor vehicle use map (MVUM) were made by the responsible official pursuant to 36 this MVUM; and will remain in effect until superseded by next year's MVUM.



It is the responsibility of the user to acquire the current MVUM. This map shows the National Forest System roads, National Forest System trails, and the areas on National Forest System lands in the Inyo National Forest that are designated for motor vehicle use pursuant to 36 Code of Federal Regulations (CFR) 212.51. This MVUM also identifies the vehicle classes allowed on each route and in each area; and any seasonal restrictions that apply on those routes and

Designation of a road, trail, or area for motor vehicle use by a particular class of vehicle under 36 CFR 212.51 should not be interpreted as encouraging or inviting use or implying that the road, trail, or area is passable, actively maintained, or safe for travel. Motor vehicle designations include parking along designated routes and at facilities associated with designated routes when it is safe to do so and when not causing damage to National Forest System resources. Seasonal weather conditions and natural events may render designated roads and trails impassable for extended periods. Designated areas may contain dangerous or impassable terrain. Many designated roads and trails may be passable only by highclearance vehicles or four-wheel-drive vehicles. Maintenance of designated roads and trails will depend on available resources, and many may receive little maintenance.

This motor vehicle use map identifies those roads, trails, and areas designated for the motor vehicle use under 36 CFR 212.51 for the purpose of enforcing the prohibition at 36 CFR 261.13. This is a limited purpose. The other public roads are shown for information and navigation purposes only and are not subject to designation under the Forest Service travel management regulation.

These designations apply only to National Forest System roads, National Forest System trails, and areas on National Forest System lands.

The U.S. Department of Agriculture (USDA) prohibits discrimination in all its programs and activities on the basis of race, color, national origin, age, disability, and where applicable, sex, marital status, familial status, parental status, religion, sexual orientation, genetic information, political beliefs, reprisal, or because all or part of an individual's income is derived from any public assistance program. (Not all prohibited bases apply to all programs.) Persons with disabilities who require alternative means for communication of program information (Braille, large print, audiotape, etc.) should contact USDA's TARGET Center at (202) 720-2600 (voice and TDD). To file a complaint of discrimination, write to USDA, Director, Office of Civil Rights, 1400 Independence Avenue, S.W., Washington, D.C. 20250-9410, or call (800) 795-3272 (voice) or (202) 720-6382 (TDD). USDA is an equal opportunity provider and employer.

