OPERATOR RESPONSIBILITIES

Operating a motor vehicle on National Forest System roads, National Forest System trails, and in areas on National Forest System lands carries a greater responsibility than operating that vehicle in a city or other developed setting. Not only must you know and follow all applicable traffic laws, you need to show concern for the environment as well as other forest users. The misuse of motor vehicles can lead to the temporary or permanent closure of any designated road, trail, or area. As a motor vehicle operator, you are also subject to State traffic law, including State requirements for licensing, registration, and operation of the vehicle in question

Motor vehicle use, especially off-highway vehicle use, involves inherent risks that may cause property damage, serious injury, and possibly death to participants. Drive cautiously and anticipate rough surfaces and features, such as snow, mud, vegetation, and water crossings common to remote driving conditions. By your participation, you voluntarily assume full responsibility for these damages, risks, and dangers. Take care at all times to protect yourself and those under your responsibility.

Much of the Inyo National Forest is remote. Medical assistance may not be readily available. Cellular telephones do not work in many areas of the Inyo National Forest. Take adequate food, water, first-aid supplies, and other equipment appropriate for the conditions and expected weather.

ALWAYS REMEMBER TO RESPECT PRIVATE LAND! PROTECT YOUR PRIVILEGE. STAY ON DESIGNATED ROADS AND TRAILS AND IN DESIGNATED AREAS.

Read and understand this map in its entirety. If you have questions please contact the Inyo National Forest for

As a motor vehicle operator on a National Forest System road, trail, or area, you must comply with this map, as well as all Federal, State, and local laws and regulations. Compliance with these rules is your

PROHIBITIONS

It is prohibited to possess or operate a motor vehicle on National Forest System lands on the Inyo National Forest other than in accordance with these designations (36 CFR 261.13).

Violators of 36 CFR 261.13 are subject to a fine of up to \$5,000, imprisonment for up to 6 months, or both (18 U.S.C. 3571(e)). This prohibition applies regardless of the presence or absence of signs.

This map does not display nonmotorized uses, oversnow uses, or other facilities and attractions on the Inyo National Forest. Obtain forest visitor information from the

Designated roads, trails, and areas may also be subject to temporary, emergency closures. As a visitor, you must comply with signs notifying you of such restrictions. A national forest may issue an order to close a road, trail, or area on a temporary basis to protect the life, health or safety of forest visitors or the natural or cultural resources in these areas. Such a temporary and/or emergency closures are consistent with the Travel Management Rule (36 CFR 212.52 (b), 36 CFR 261 subpart B).

The designation "road or trail open to all motor vehicles" does not supersede State traffic law.

Motor Vehicle Use Map National Forest **Mono Lake** & Pizona -

CALIFORNIA (OREST SERVICE) 2018 Forest Service

United States Department of Agriculture

Montgomery Pass

INFORMATION SOURCES

Inyo National Forest Website: www.fs.usda.gov/inyo Forest Supervisor's Office InterAgency Visitor Center Inyo National Forest (Intersection of Hwy 395 and Hwy 136) 351 Pacu Lane, Suite 200 Bishop, CA 93514 Lone Pine, CA 93545 (760) 873-2400 (760) 876-6222 (760) 873-2538 TDD (760) 876-6223 TDD

Mammoth Ranger Station Mono Basin Scenic Area & Visitor Center P.O. Box 429 P.O. Box 148 Mammoth Lakes, CA 93546 Lee Vining, CA 93541 (760) 924-5500 (760) 873-2408

(760) 924-5531 TDD lount Whitney Ranger Station P.O. Box 8 Lone Pine, CA 93545 (760) 876-6200 (760) 876-6201 TDD

(760) 873-2501 TDD In Case of Emergency In case of medical or law enforcement emergencies, dial 911. Please be advised that many areas of the forest are not

covered by regular cell phone service.

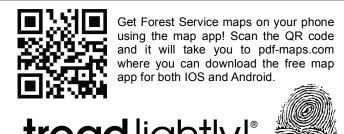
(760) 647-3045 TDD

798 North Main Street

Bishop, CA 93514

(760) 873-2500

te Mountain Ranger Station



Roads Open to Highway Legal Vehicles Only:

These roads are open only to motor vehicles licensed under State law for general operation on all public roads within the

Roads Open to All Vehicles:

These roads are open to all motor vehicles, including smaller off-highway vehicles that may not be licensed for highway use (but not to oversize or overweight vehicles under State traffic law).

Trails Open to All Vehicles:

These trails are open to all motor vehicles, including both highway legal and nonhighway legal vehicles.

Trails Open to Vehicles 50"or Less in Width:

These trails are open only to motor vehicles less than 50 inches in width at the widest point on the vehicle.

Trails Open to Motorcycles Only:

•••••• These trails are open only to motorcycles. Sidecars are not

Seasonal Designation:

This symbol, used in conjunction with one of the other road or trail symbols, indicates that the road or trail is open only during certain portions of the year. Refer to Seasonal and Special Designation Table for further instructions.

Other Public Roads and Trails: -Highways, U.S., State Other Public Roads

These symbols are used to show routes the Forest Service does not have jurisdiction over and has not designated for motorized use. These symbols are part of the reference layers showing connections to towns and cities outside the forest boundary.

Short Route Identifier:

This symbol is used for routes that are too short to show an actual symbol type on the map. The symbol contains the number of the road or trail. Users should refer to the corresponding number in the Short Route Table for

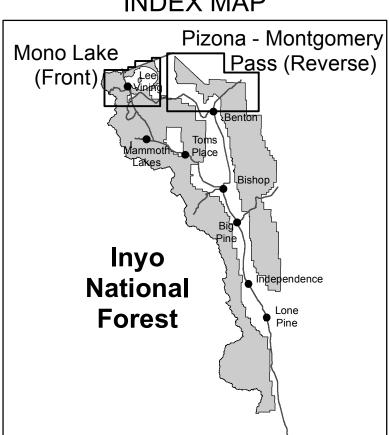
designation information. Areas Open to Cross Country Travel:

These are areas on National Forest System land that allow cross-country travel by motorized vehicles. Specific vehicle classes and seasonal designations may be indicated in the Seasonal and Special Designation Table.

Parking Notes

Motor vehicles may be parked within one vehicle length from the edge of the road suface when it is safe to do so without causing damage to NFS resources or facilities, unless prohibited by state law, a traffic sign, or an order (36 CFR261.54).

INDEX MAP



VICINITY MAP



Campground Notes

All roads within Big Bend Campground are

open to Highway Legal Vehicles, Yearlong. All roads within Morraine Campground are open to Highway Legal Vehicles, Yearlong.

All roads within Saddlebag Lake Campground are

EXPLANATION OF LEGEND ITEMS

Roads Open to Highway Legal Vehicles Roads Open to All Vehicles ===== Trails Open to All Vehicles ---- Trails Open to Vehicles 50" or Less in Width ····· Trails Open to Motorcycles Only Seasonal Designation

Legend

(See Seasonal Designation Table) Highways, US, State Other Public Roads Short Route Identifier (See Short Route Table)

Areas Open to Cross-Country Travel lacksquareForest Service Campground

Picnic Area Information Site Δ

Forest Boundary National Forest System Lands

Non-National Forest System Lands within the National Forest


Wilderness Areas

Short Route Table - Mono Lake Map Routes Less Than 1,100 Feet Roads Open to Highway

	Roads Open to F	iigiiway					
Legal Vehicles Only, Yearlong							
Route Number	Length in Feet	Route Number	Length in Fe				
01N01	494	01N46A	450				
01 N 01A	222	01N46B	197				
01N01A-1	362	01N46C	249				
01 N 01B	860	01N46D	341				
01N04B	213	01N46E	137				
01N04C	700	01N46F	142				
01N04D	554	01N46G	401				
01N04E-1	56	01N46H	467				
01N08	621	01N51B	785				
01N21B-1	145	01S21L	258				
01N27	313	02N02	231				

PURPOSE AND CONTENTS OF THIS MAP

The designations shown on this motor vehicle use map (MVUM) were made by the responsible official pursuant to 36 CFR 212.51; are effective as of the date on the front cover of this MVUM; and will remain in effect until superseded by next year's MVUM.



It is the responsibility of the user to acquire the current MVUM. This map shows the National Forest System roads, National Forest System trails, and the areas on National Forest System lands in the Inyo National Forest that are designated for motor vehicle use pursuant to 36 Code of Federal Regulations (CFR) 212.51. This MVUM also identifies the vehicle classes allowed on each route and in each area; and any seasonal restrictions that apply on those routes and in those areas.

Designation of a road, trail, or area for motor vehicle use by a particular class of vehicle under 36 CFR 212.51 should not be interpreted as encouraging or inviting use or implying that the road, trail, or area is passable, actively maintained, or safe for travel. Motor vehicle designations include parking along designated routes and at facilities associated with designated routes when it is safe to do so and when not causing damage to National Forest System resources. Seasonal weather conditions and natural events may render designated roads and trails impassable for extended periods. Designated areas may contain dangerous or impassable terrain. Many clearance vehicles or four-wheel-drive vehicles. Maintenance resources, and many may receive little maintenance.

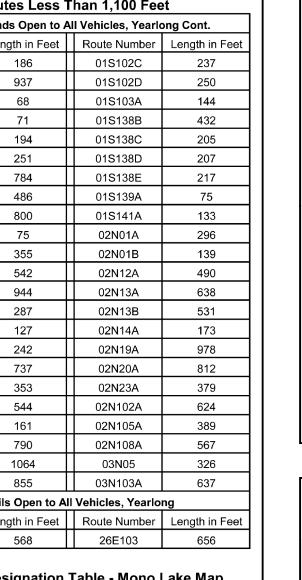
and areas designated for the motor vehicle use under 36 CFR 212.51 for the purpose of enforcing the prohibition at 36 CFR 261.13. This is a limited purpose. The other public roads are shown for information and navigation purposes only and are not subject to designation under the Forest Service travel

National Forest System lands.

(voice and TDD). To file a complaint of discrimination, write to USDA, Director, Office of Civil Rights, 1400 Independence Avenue, S.W., Washington, D.C. 20250-9410, or call (800) 795-3272 (voice) or (202) 720-6382 (TDD). USDA is an equal opportunity provider and employer.

Short Route Table - Mono Lake Map Routes Less Than 1,100 Feet Roads Open to All Vehicles, Yearlong							
01N01D	471	01N54D	446				
01N03B	15	01N65A	214				
01N03C	212	01N66A	88				
01N04F	190	01N102	779				
01N04G	369	01N105A	75				
01N04H	274	01N105B	40				
01N04J	355	01N105C	187				
01N04K	301	01N106A	258				
01N05A	905	01N106B	265				
01N11B	215	01N107A	705				
01N15	172	01N107B	139				
01N16B	307	01S02A	557				
01N17B	496	01S04B	160				
01N21C-1	441	01S06A	709				
01N21C-2	1096	01S07A	272				
01N21G	758	01S07C	942				
01N21H	224	01S07E	514				
01N21J	147	01S07G	784				
01N22	603	01S07H	765				
01N25A	486	01S07J	508				
01N25B	312	01S09A	866				
01N30A	761	01S19C	387				
01N31A	326	01S19H	766				
01N31B	81	01S21D	176				
01N31C	210	01S21H	229				
01N38A	383	01S23A	572				
01N38B	345	01S23B	313				
01N38C	466	01S25B	211				
01N44E	827	01S27B	911				
01N50A	872	01S27C	324				
01N50C	712	01S27D	58				
01N50D	336	01S27E	165				
01N51F	223	01S27F	859				
01N54A	187	01S27G	42				
01N54B	82	01S28A	736				
01N54C	123	01S29A	338				

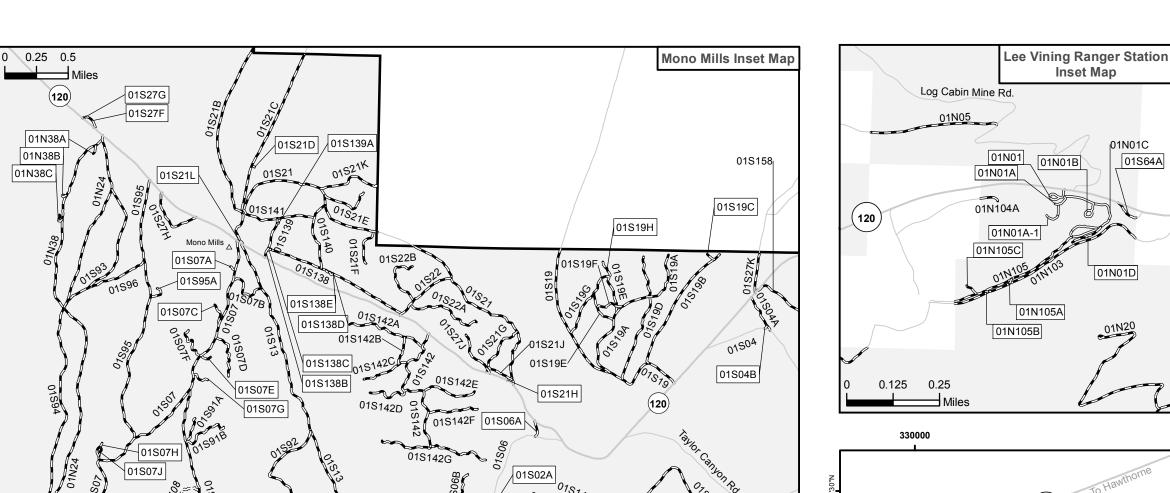
Short Route Table - Mono Lake Map							
Routes Less Than 1,100 Feet Roads Open to All Vehicles, Yearlong Cont.							
Route Number	Length in Feet	Ī	Route Number	Length in Feet			
01S29B	186		01S102C	237			
01S29E	937		01S102D	250			
01S29F	68		01S103A	144			
01S29H	71		01S138B	432			
01S29J	194		01S138C	205			
01S36A	251		01S138D	207			
01S52B	784		01S138E	217			
01S52C	486		01S139A	75			
01S53A	800		01S141A	133			
01S52D	75		02N01A	296			
01S64A	355		02N01B	139			
01S64B	542		02N12A	490			
01S64C	944		02N13A	638			
01S64G	287		02N13B	531			
01S64H	127		02N14A	173			
01S64J	242		02N19A	978			
01S64K	737		02N20A	812			
01S64L	353		02N23A	379			
01S64M	544		02N102A	624			
01S64N	161		02N105A	389			
01S95A	790		02N108A	567			
01S102A	1064		03N05	326			
01S102B	855		03N103A	637			
	Trails Open to A	II	Vehicles, Yearlo	ng			
Route Number	Length in Feet		Route Number	Length in Feet			
25E101	568		26E103	656			

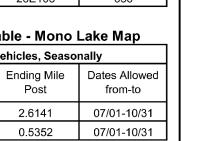


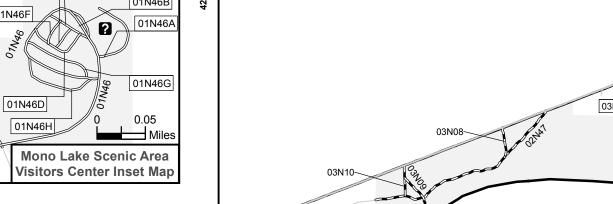
Seasonal Designation Table - Mono Lake Map								
Trails Open to All Vehicles, Seasonally								
Route Number	Beginning Mile Post	Ending Mile Post	Dates Allowed from-to					
25E102	0.3692	2.6141	07/01-10/31					

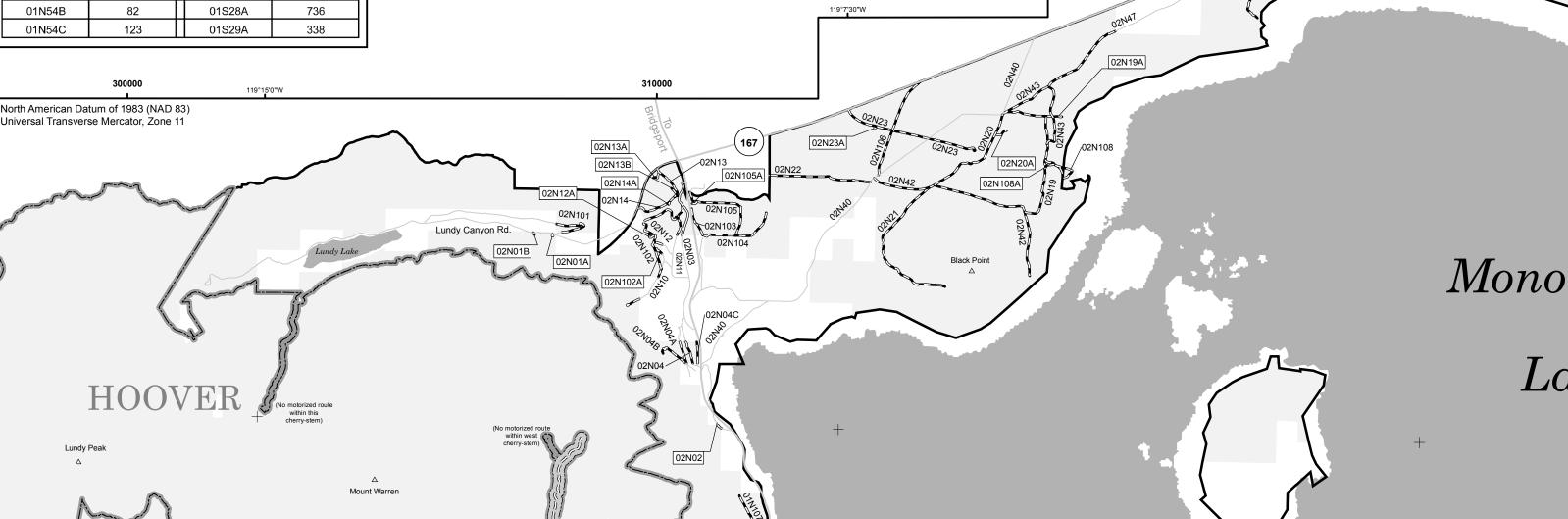
0.0000

25E102A



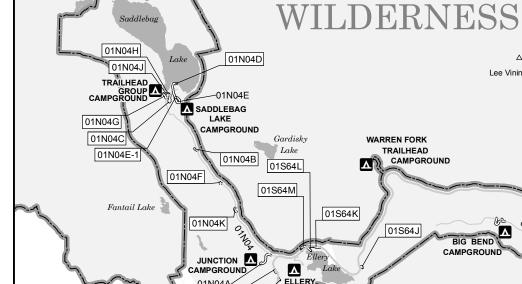






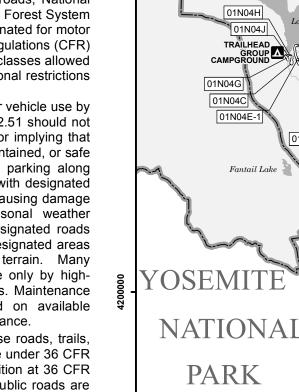
Lee Vining

R.S.



designated roads and trails may be passable only by highof designated roads and trails will depend on available This motor vehicle use map identifies those roads, trails,

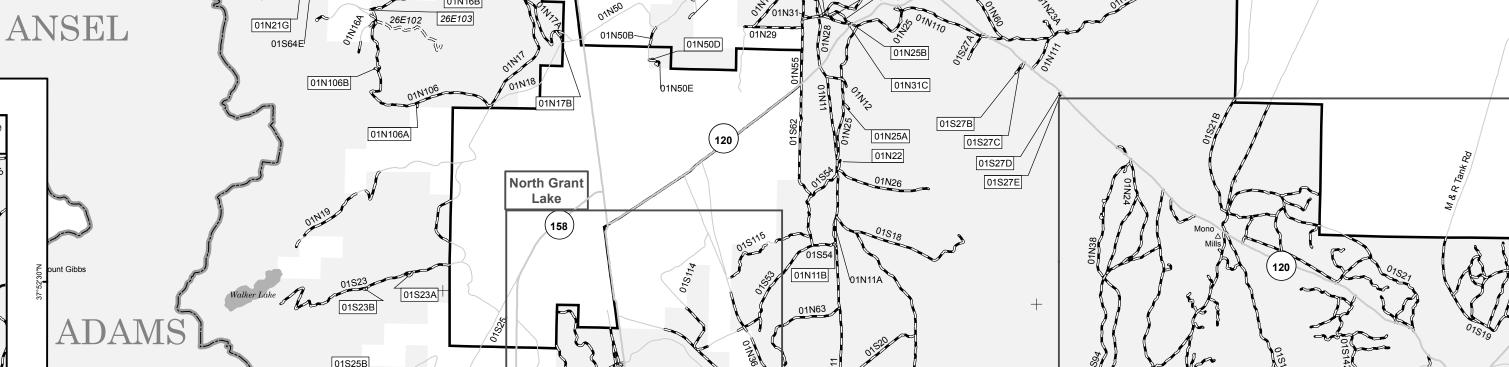
These designations apply only to National Forest System roads, National Forest System trails, and areas on



PARK

The U.S. Department of Agriculture (USDA) prohibits discrimination in all its programs and activities on the basis of race, color, national origin, age, disability, and where applicable, sex, marital status, familial status, parental status, religion, sexual orientation, genetic information, political beliefs, reprisal, or because all or part of an individual's income is derived from any public assistance program. (Not all prohibited bases apply to all programs.) Persons with disabilities who require alternative means for communication of program information (Braille, large print, audiotape, etc. should contact USDA's TARGET Center at (202) 720-2600

orth Grant Lake Miles Inset Map 01S103A 01S29H



Mono Mills

open to Highway Legal Vehicles, Yearlong.